

ARA-DAC Weekly Analysis Result: 2180 (GFA)

Technical Report

GPS Week: 2180 (GFA)

<http://geolabpasaia.org/gnss/ARA-euref/>

ARA-DAC details:

Contact person: J. Zurutuza

Contact mail: geodesia@aranzadi.eus

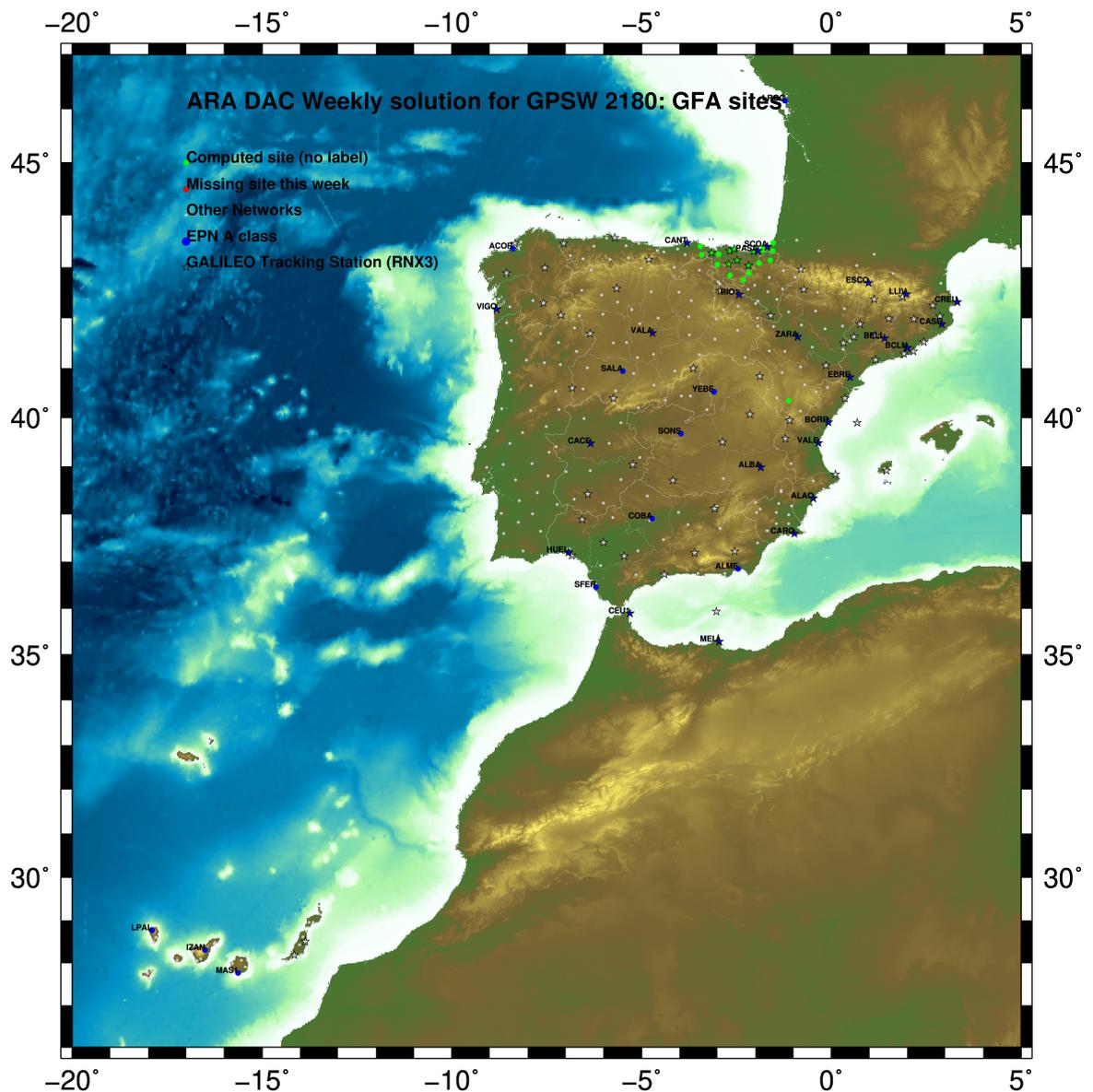
Report generated on 2021/11/07 at 12:44:12



1 Introduction

In may 2015 ARA (EUREF's acronym of the ARANZADI's Department of Applied Geodesy), kicks off as a EUREF's Operational Center. In July 2015, the Densification solutions ARA computes routinely in a weekly basis start being submitted to the EUREF's EPN Densification Project.

2 Map of Computed Sites



GM 2021 Nov 07 12:44:03

Fig.1: Computed Sites for GPS Week2180 (GFA)

3 Main Computation Parameters

The main parameters considered in the ARA analysis follow strictly the EPN recommendations.

- Preprocessing: Independent baselines are defined by the criterion of maximum common observations. Cycle slips are fixed with the MAUPRP program, analysing triple phase differences for each independent baseline. If MAUPRP does not fix all slips for one station, that station is edited out.
- Basic Observable : Carrier phase, L_1 and L_2 ; a priori sigma of single differences: 0.002 m.
 - sampling (for ambiguity resolution): 30 s
 - sampling (for final processing): 180 s
 - Systems: GPS+GLONASS observations are used (Galileo also used if available from GPSW 1986 on)
- Modelled observable: Double differences of carrier phase using different combinations based on the distance.
- Ground antenna phase center calibrations: Group APCV used from the PCV_COD.I14 file and individual calibrations from EPNC_14.ATX. EPN_A class sites (CRD + VEL) IGb14 used to define the reference frame (from GPSW 1934). If individual calibrations, other from these, are available, they are also included in the analysis.
- Troposphere:
 - 3 deg elev. cutoff; elevation dependent weighting
 - VMF1 mapping function. ZPD parameters are estimated using the VMF1 mapping function.
 - CHENHER gradient estimation model.
- Ionosphere: no a priori model, ionospheric effect almost removed by iono free combination.
- Ocean Loading: FES2004 (Scherneck).
- Atmosph. Loading: computed from a global grid using the GRDS1S2 program of Bernese 5.2.

4 Estimated Parameters

- Adjustment: Least Squares
- Rejection Criteria: 3*rms of single differences, in the weekly combination of daily normal equations (ADDNEQ)
- Station coordinates: minimum constraints (MC) to EPN A class sites (only translations).
- Troposphere: 3 deg. After having obtained coordinates valid for the entire week, tropospheric zenith delay is solved at each site at intervals of 1 hour throughout the week, holding the coordinates constrained at the weekly values.
- Ionospheric: second and third "High Order Ionosphere (HOI)" corrections used, using CODE files, to improve Ambiguity Resolution.
- Satellite clock bias: not estimated because are eliminated by double differencing the phase data.
- Receiver clock bias: not estimated because are eliminated by double differencing the phase data.
- Orbits and ERPs: CODE's orbits and ERP for both rapid and final solutions. DE405 planetary ephemeris and JGM3 Earth geopotential model is used.
- Tidal displacements: according to IERS2010 Conventions. Atmospheric loading corrections used.

- Ambiguity: an advanced ambiguity resolution (AR) scheme is included:
 - Code-Based Wideline (WL) AR for baselines shorter than 6000km, a Melbourne-Wuebbena wide-lane and narrow-lane AR is computed.
 - Phase-Based Wideline (L_5) AR for baselines shorter than 200km, the code-based wide-lane AR is replaced by a phase-only wide-lane with a subsequent narrow-lane AR.
 - Quasi-Ionosphere-Free (QIF)AR for the remaining real-valued ambiguities for baselines shorter than 2000km.
 - Direct L_1/L_2 AR for baselines shorter than 20km
- AR Verification: Each baseline is processed by introducing the resolved integer ambiguities and checking the residuals. If there is any problem, the ambiguities are re-initialized.

5 Computed Coordinates

In this section the adjusted coordinates are summarized. Note that the sites with an A flag are the computed ones, whereas sites flagged as W are the ones used in the Minimal Constraints condition.

5.1 IGB14

The Reference Frame considered in this section is IGB14, release C2130.

ARA LAC 2180 WEEK FINAL COMBINATION: PRECISE ORBITS						07-NOV-21 09:16
LOCAL GEODETIC DATUM: IGB14						EPOCH: 2021-10-20 12:00:00
NUM	STATION NAME	X (M)	Y (M)	Z (M)	FLAG	
4	ACOR 13434M001	4594489.53314	-678367.39451	4357066.31149	W	
39	ALDA 19383M001	4687280.14077	-190876.52385	4308106.98504	A	
50	ALSA 19419M001	4677250.80519	-176770.34969	4319079.90186	A	
53	AMUR 19388M001	4661499.42327	-244591.21376	4332269.91480	A	
100	BIAZ 10074M002	4634456.02124	-124344.93232	4365785.48732	A	
101	BIDA 00000M000	4644177.79398	-145778.28112	4354832.51402	A	
113	BRZR 19387M001	4662220.96090	-220769.85605	4333309.46820	A	
104	CACE 13447M001	4899866.48042	-544566.99192	4033770.23496	W	
116	CANT 13438M001	4625924.28500	-307096.19047	4365771.58453	W	
154	CHER 00000M000	4645879.99414	-125721.86738	4353624.11688	A	
162	CREU 13432M001	4715420.09782	273178.10454	4271946.86891	W	
204	EBRE 13410M001	4833519.96058	41537.43595	4147461.74258	W	
180	ELGE 19353S001	4657557.36500	-202241.42527	4338991.91681	A	
182	EMAZ 17001M001	4645924.17652	-276949.82271	4347759.60479	A	
209	GERN 19389M001	4642811.28905	-217222.88077	4353278.90791	A	
257	HOND 15012M002	4640529.28214	-145676.94086	4358761.78047	A	
235	IHEL 19352S001	4645951.40201	-165574.45878	4352550.45010	A	
240	ISPS 19484M001	4640596.45178	-208963.73333	4356391.94393	A	
245	KAST 19499M001	4646949.05149	-240747.22739	4348015.02515	A	
252	LARE 19440M001	4632831.92449	-279026.09996	4360314.45898	A	
256	LAZK 19354S001	4666098.31064	-178186.14680	4330463.69942	A	
261	LEIT 19428M001	4663520.90761	-155858.67373	4334519.91352	A	
334	ORDN 19427M001	4659695.75215	-130864.69091	4338948.91364	A	
345	PAS2 19351S001	4644909.02958	-156645.02527	4353623.10567	A	
493	PASA 19351S001	4644909.02917	-156645.02529	4353623.10556	W	
553	RID1 13448M002	4708446.80052	-199490.24022	4284089.76732	W	
558	SALA 13469M001	4803054.46052	-462131.02630	4158379.11037	W	
566	SCDA 10088M002	4639940.46877	-136224.89784	4359552.44663	W	
418	SOPU 19386M001	4643997.87732	-255913.86323	4350063.17174	A	
443	TERU 13487M001	4867391.28349	-95523.29974	4108341.70653	A	
493	VITO 19385M001	4679397.67491	-218436.45994	4314898.39906	A	
752	YEBE 13420M001	4848724.53676	-261631.88315	4123094.35728	W	
755	ZARA 13462M001	4773803.13903	-73505.94001	4215454.12469	W	

5.2 ETRF2000 (ETRS89) Coordinates

European Terrestrial Reference System, 1989 (ETRS89) is realized by ETRF2000 (Boucher and Altamimi, 2011) and (Altamimi, 2017).

ETRF2000 FINAL COORD. wk 2180						07-NOV-21 09:16
LOCAL GEODETIC DATUM: ETRF2000						EPOCH: 2021-10-20 12:00:00
NUM	STATION NAME	X (M)	Y (M)	Z (M)	FLAG	
4	ACOR 13434M001	4594489.85882	-678367.97828	4357065.86308	W	
39	ALDA 19383M001	4687280.52435	-190877.11701	4308106.53551	A	
50	ALSA 19419M001	4677251.19137	-176770.94168	4319079.45333	A	
53	AMUR 19388M001	4661499.80188	-244591.80417	4332269.46667	A	
100	BIAZ 10074M002	4634456.41752	-124345.51934	4365785.04296	A	
101	BIDA 00000M000	4644178.18674	-145778.86930	4354832.06859	A	
113	BRZR 19387M001	4662221.34260	-220770.44648	4333309.02033	A	
104	CACE 13447M001	4899866.79880	-544567.60953	4033769.76337	W	
116	CANT 13438M001	4625924.65823	-307096.77704	4365771.13848	W	
154	CHER 00000M000	4645880.38933	-125722.45569	4353623.67157	A	
162	CREU 13432M001	4715420.53713	273177.50988	4271946.42304	W	
204	EBRE 13410M001	4833520.36142	41536.82723	4147461.28410	W	
180	ELGE 19353S001	4657557.74946	-202242.01513	4338991.46956	A	
182	EMAZ 17001M001	4645924.55221	-276950.41147	4347759.15751	A	
209	GERN 19389M001	4642811.67268	-217223.46900	4353278.46166	A	
257	HOND 15012M002	4640529.67520	-145676.52863	4358781.33534	A	
235	IHEL 19352S001	4645951.79210	-165575.04722	4352550.00427	A	
240	ISPS 19484M001	4640596.83694	-206964.32129	4356391.49800	A	
245	KAST 19499M001	4646949.43176	-240747.81616	4348014.57826	A	
252	LARE 19440M001	4632832.30085	-279026.68724	4360314.01274	A	
256	LAZK 19354S001	4666098.69749	-178186.73754	4330463.25178	A	
261	LEIT 19428M001	4663521.29758	-155859.26412	4334519.46638	A	
334	ORDN 19427M001	4659696.14560	-130865.28079	4338948.46714	A	
345	PAS2 19351S001	4644909.42088	-156645.61357	4353622.66004	A	
493	PASA 19351S001	4644909.42047	-156645.61359	4353622.65993	W	
553	RID1 13448M002	4708447.18122	-199490.83577	4284089.31596	W	
558	SALA 13469M001	4803054.79866	-462131.63304	4158378.64781	W	
566	SCDA 10088M002	4639940.86308	-136225.48552	4359552.00167	W	
418	SOPU 19386M001	4643998.25583	-255914.45170	4350062.72489	A	
443	TERU 13487M001	4867391.66413	-95523.91269	4108341.24351	A	
493	VITO 19385M001	4679398.05552	-218437.05229	4314897.94981	A	
752	YEBE 13420M001	4848724.89756	-261632.49451	4123093.89363	W	
755	ZARA 13462M001	4773803.53047	-73506.54248	4215453.66961	W	

5.3 ETRF2014 (ETRS89) Coordinates

European Terrestrial Reference System, 1989 (ETRS89) is realized by ETRF2014 (Boucher and Altamimi, 2011) and (Altamimi, 2017).

ETRF2014 FINAL COORD. wk 2180		07-NOV-21 09:16			
LOCAL GEODETIC DATUM: ETRF2014		EPOCH: 2021-10-20 12:00:00			
NUM	STATION NAME	X (M)	Y (M)	Z (M)	FLAG
4	ACDR 13434M001	4594489.81801	-678368.01604	4357065.91432	W
39	ALDA 19383M001	4687280.48121	-190877.15608	4308106.58663	A
50	ALSA 19419M001	4677251.14828	-176770.98084	4319079.50449	A
53	AMUR 19388M001	4661499.75917	-244591.84316	4332269.51784	A
100	BLAZ 10074M002	4634456.37470	-124345.55886	4365785.09427	A
101	BIDA 00000M000	4644178.14389	-145778.90870	4354832.11986	A
113	BRZR 19387M001	4662221.29981	-220770.48555	4333309.07150	A
104	CACE 13447M001	4899866.75438	-544567.64648	4033769.81381	W
116	CANT 13438M001	4625924.61608	-307096.81597	4365771.18973	W
154	CHER 00000M000	4645880.34640	-125722.49516	4353623.72284	A
162	CREU 13432M001	4715420.49203	273177.46935	4271946.47439	W
204	EBRE 13410M001	4833520.31591	41536.78798	4147461.33496	W
180	ELGE 19353S001	4657557.70665	-202242.05428	4338991.52075	A
182	EMAZ 17001M001	4645924.50977	-276950.45041	4347759.20871	A
209	GERN 19389M001	4642811.63008	-217223.50817	4353278.51290	A
257	HOND 15012M002	4640529.63239	-145676.56805	4358781.38662	A
235	IGEL 19352S001	4645951.74930	-165575.08655	4352550.05552	A
240	ISPS 19484M001	4640596.79433	-206964.36050	4356391.54924	A
245	KAST 19499M001	4646949.38919	-240747.85522	4348014.62947	A
252	LARE 19440M001	4632832.25854	-279026.72623	4360314.06397	A
256	LAZK 19354S001	4666098.65452	-178186.77674	4330463.30297	A
261	LEIT 19428M001	4663521.25457	-155859.30341	4334519.51759	A
334	ORON 19427M001	4659696.10254	-130865.32018	4338948.51837	A
345	PAS2 19351S001	4644909.37805	-156645.65293	4353622.71130	A
493	PASA 19351S001	4644909.37764	-156645.65295	4353622.71119	W
553	RI01 13448M002	4708447.13787	-199490.87472	4284089.36700	W
558	SALA 13469M001	4803054.75510	-462131.67068	4158378.69851	W
566	SOLA 10088M002	4639940.82024	-136225.52497	4359552.05295	W
418	SOPU 19386M001	4643998.21334	-255914.49073	4350062.77610	A
443	TERU 13487M001	4867391.61873	-95523.95133	4108341.29420	A
493	VITO 19385M001	4679398.01255	-218437.09130	4314898.00094	A
752	YEBE 13420M001	4848724.85291	-261632.53265	4123093.94428	W
755	ZARA 13462M001	4773803.48602	-73506.58158	4215453.72056	W

6 Quality Control

6.1 Mean and Daily Repeatabilities

In this section, the mean and daily repeatabilities of the sites are shown. Repeatabilities refer to the IGB14 solution and are given with respect to the Local frame (North-East-Up).

ARA LAC 2180 WEEK FINAL COMBINATION: PRECISE ORBITS 07-NOV-21 09:16

Station	#Days	Weekday 0123456	Repeatability (mm)		
			N	E	U
ACOR 13434M001	7	XXXXXX	1.79	1.46	2.02
ALDA 19383M001	2	XX	2.27	0.39	4.77
ALSA 19419M001	7	XXXXXX	1.74	0.90	4.40
AMUR 19388M001	2	XX	0.96	1.05	7.16
BLAZ 10074M002	7	XXXXXX	0.76	1.01	3.94
BIDA 00000M000	7	XXXXXX	1.44	0.76	4.03
BRZR 19387M001	7	XXXXXX	2.60	3.10	5.83
CACE 13447M001	7	XXXXXX	0.56	0.42	1.63
CANT 13438M001	7	XXXXXX	0.59	1.25	3.43
CHER 00000M000	6	X XXXXX	1.92	3.22	8.39
CREU 13432M001	7	XXXXXX	1.04	1.16	2.23
EBRE 13410M001	7	XXXXXX	0.76	0.79	2.69
ELGE 19353S001	7	XXXXXX	1.08	2.19	4.00
EMAZ 17001M001	2	XX	1.27	1.24	5.85
GERN 19389M001	7	XXXXXX	1.75	1.80	3.29
HOND 15012M002	7	XXXXXX	0.92	1.86	2.90
IGEL 19352S001	7	XXXXXX	1.43	1.02	4.35
ISPS 19484M001	7	XXXXXX	0.84	1.32	4.82
KAST 19499M001	2	XX	0.92	1.20	5.32
LARE 19440M001	7	XXXXXX	1.17	1.27	3.05
LAZK 19354S001	7	XXXXXX	0.94	1.92	6.67
LEIT 19428M001	7	XXXXXX	0.95	0.84	4.99
ORON 19427M001	7	XXXXXX	1.41	0.42	3.48
PAS2 19351S001	7	XXXXXX	2.08	0.82	4.24
PASA 19351S001	6	XX XXXX	0.99	0.58	2.89
RI01 13448M002	7	XXXXXX	0.49	0.70	1.30
SALA 13469M001	7	XXXXXX	0.63	0.62	1.43
SCDA 10088M002	7	XXXXXX	2.76	1.98	5.30
SOPU 19386M001	7	XXXXXX	0.83	1.56	4.70
TERU 13487M001	7	XXXXXX	0.49	0.73	4.63
VITO 19385M001	2	XX	0.99	0.99	2.74
YEBE 13420M001	7	XXXXXX	0.80	0.48	2.82
ZARA 13462M001	7	XXXXXX	0.27	0.61	1.82

Comparison of individual solutions:

ACOR 13434M001	N	1.79	-0.06	1.35	3.58	-0.73	-0.74	-1.31	-1.29
ACOR 13434M001	E	1.46	0.89	1.92	0.41	-2.66	-0.60	-0.43	-0.76
ACOR 13434M001	U	2.02	0.33	-0.14	-3.62	1.27	-3.04	0.56	0.01
ALDA 19383M001	N	2.27	2.08	-0.90					
ALDA 19383M001	E	0.39	0.24	-0.31					
ALDA 19383M001	U	4.77	-4.77	0.04					
ALSA 19419M001	N	1.74	0.90	-1.69	-2.91	-0.92	0.93	1.82	1.01
ALSA 19419M001	E	0.90	0.31	0.55	-0.06	-2.06	-0.20	0.04	0.44
ALSA 19419M001	U	4.40	1.02	-0.19	-6.63	-3.00	6.55	2.55	3.56
AMUR 19388M001	N	0.96	0.32	0.90					
AMUR 19388M001	E	1.05	0.24	1.03					
AMUR 19388M001	U	7.16	1.90	-6.90					
BLAZ 10074M002	N	0.76	-0.44	-1.19	-0.51	-0.94	0.39	0.52	-0.57
BLAZ 10074M002	E	1.01	-1.19	0.77	-0.79	1.73	-0.66	0.04	-0.22
BLAZ 10074M002	U	3.94	4.19	1.32	3.79	4.91	-0.99	0.69	-5.81
BIDA 00000M000	N	1.44	-0.65	-0.26	-0.80	-2.39	1.84	1.12	-0.96
BIDA 00000M000	E	0.76	-0.25	0.89	1.07	-0.14	-1.22	0.07	0.03
BIDA 00000M000	U	4.03	-0.59	1.98	-1.02	9.48	-1.31	0.75	0.15
BRZR 19387M001	N	2.60	0.63	3.16	-2.32	-4.45	0.81	0.14	2.09
BRZR 19387M001	E	3.10	1.72	1.60	0.04	-7.06	0.92	0.95	0.81
BRZR 19387M001	U	5.83	4.17	-6.08	-8.77	-6.38	0.52	5.11	2.28
CACE 13447M001	N	0.56	-0.72	0.21	0.52	0.35	-0.41	-0.58	-0.63
CACE 13447M001	E	0.42	0.01	-0.71	0.24	0.50	0.44	-0.23	0.03
CACE 13447M001	U	1.63	2.39	0.27	1.10	0.60	-2.78	-0.46	0.78
CANT 13438M001	N	0.59	0.16	-0.12	0.87	0.76	-0.65	-0.51	0.04
CANT 13438M001	E	1.25	0.59	1.92	0.79	-2.06	-0.51	-0.43	-0.02
CANT 13438M001	U	3.43	3.63	-6.59	-2.65	-2.39	0.31	0.91	0.38
CHER 00000M000	N	1.92	-3.14		0.78	-0.60	2.63	-0.07	-0.86
CHER 00000M000	E	3.22	-1.25		1.36	-6.47	2.20	0.45	1.18
CHER 00000M000	U	8.39	14.59		5.88	-7.05	-6.65	1.08	-3.06
CREU 13432M001	N	1.04	-0.27	-0.45	-0.03	1.70	-1.04	1.39	-0.61
CREU 13432M001	E	1.16	-0.31	-0.59	-1.66	1.48	-0.24	1.48	-0.69
CREU 13432M001	U	2.23	-0.28	-1.21	1.09	1.71	1.67	1.86	-4.22
EBRE 13410M001	N	0.76	-0.94	0.47	0.22	0.72	-0.25	-0.86	1.00
EBRE 13410M001	E	0.79	0.06	-0.23	0.09	0.62	1.38	-0.25	-1.17
EBRE 13410M001	U	2.69	5.17	-1.28	-1.71	-1.50	2.84	0.60	-1.20
ELGE 19353S001	N	1.08	0.35	0.92	0.89	1.08	-1.81	-0.80	-0.43
ELGE 19353S001	E	2.19	-0.72	0.50	-2.56	4.32	-1.39	-0.46	-0.84
ELGE 19353S001	U	4.00	0.97	-7.05	3.22	-5.81	-1.07	0.22	0.32
EMAZ 17001M001	N	1.27	0.40	-1.21					
EMAZ 17001M001	E	1.24	1.22	0.21					
EMAZ 17001M001	U	5.85	-0.38	-5.84					
GERN 19389M001	N	1.75	-0.63	2.97	-0.80	-2.66	-0.35	0.44	1.12
GERN 19389M001	E	1.80	0.83	2.67	0.09	-2.06	-2.37	-0.91	0.93
GERN 19389M001	U	3.29	0.41	-7.55	-1.05	1.98	-0.38	-0.31	-1.59
HOND 15012M002	N	0.92	0.07	-0.70	-0.17	-2.00	0.24	0.52	-0.42
HOND 15012M002	E	1.86	0.91	1.77	0.08	-3.93	0.90	0.26	0.72
HOND 15012M002	U	2.90	-3.73	-0.97	3.16	2.11	1.27	3.29	2.98
IGEL 19352S001	N	1.43	-0.85	-1.42	2.00	1.15	-1.78	-0.36	-0.99
IGEL 19352S001	E	1.02	-0.58	1.06	-0.96	1.62	-1.02	-0.26	0.32
IGEL 19352S001	U	4.35	-3.54	-0.98	0.93	9.05	0.91	3.99	-0.65
ISPS 19484M001	N	0.84	0.08	1.34	-0.10	-0.96	-1.04	0.32	0.55
ISPS 19484M001	E	1.32	-0.05	1.00	-2.22	1.58	-1.17	0.57	-0.51
ISPS 19484M001	U	4.82	2.27	-6.96	-7.46	-0.10	-1.61	5.25	-0.38
KAST 19499M001	N	0.92	0.36	0.85					
KAST 19499M001	E	1.20	0.07	1.20					
KAST 19499M001	U	5.32	0.28	-5.31					
LARE 19440M001	N	1.17	-0.27	-0.54	1.95	-0.22	-0.36	-1.53	1.23

LARE	19440M001	E	1.27	2.01	-0.54	1.26	-1.30	-1.37	-0.37	0.26
LARE	19440M001	U	3.05	-1.71	-4.57	-0.56	-4.64	0.24	2.51	1.99
LAZK	19354S001	N	0.94	-0.06	-1.78	-0.54	1.28	0.32	-0.24	0.10
LAZK	19354S001	E	1.92	-0.21	0.44	-2.37	3.71	-1.36	-0.64	-0.38
LAZK	19354S001	U	6.67	-0.88	-2.73	7.81	8.88	5.46	-8.20	-4.63
LEIT	19428M001	N	0.95	-0.11	-1.48	-0.88	-0.99	0.12	0.97	0.72
LEIT	19428M001	E	0.84	-0.44	0.14	0.77	1.40	-0.67	-0.43	-0.93
LEIT	19428M001	U	4.99	2.66	-2.25	-2.68	11.14	-1.24	-0.74	1.94
ORON	19427M001	N	1.41	-0.70	-0.82	-1.17	2.94	-0.29	0.58	-0.58
ORON	19427M001	E	0.42	-0.39	0.72	-0.22	-0.46	-0.17	-0.16	-0.24
ORON	19427M001	U	3.48	-1.36	2.59	1.78	7.07	-0.40	-1.97	-2.65
PAS2	19351S001	N	2.08	0.31	-0.34	0.23	-5.06	0.20	-0.08	-0.22
PAS2	19351S001	E	0.82	0.37	-1.21	-0.79	-0.95	0.37	-0.67	0.61
PAS2	19351S001	U	4.24	-3.58	-1.10	0.99	9.25	2.45	0.58	0.91
PASA	19351S001	N	0.99	0.63	-0.07		-2.01	-0.09	-0.41	-0.49
PASA	19351S001	E	0.58	0.52	-0.43		-0.59	0.46	-0.47	0.68
PASA	19351S001	U	2.89	-3.08	0.56		4.43	2.83	1.53	1.38
RID1	13448M002	N	0.49	0.39	0.57	0.38	-0.42	-0.42	-0.08	-0.67
RID1	13448M002	E	0.70	0.43	0.76	-0.14	-0.27	-1.11	-0.64	0.66
RID1	13448M002	U	1.30	-1.18	0.47	0.09	0.61	2.45	1.01	-1.05
SALA	13469M001	N	0.63	1.02	0.39	0.05	-1.00	0.04	-0.29	0.26
SALA	13469M001	E	0.62	0.32	-0.99	0.57	0.54	-0.68	-0.27	-0.29
SALA	13469M001	U	1.43	-1.94	0.55	0.05	-2.51	0.94	-0.40	-0.91
SCDA	10088M002	N	2.76	-2.05	0.33	4.08	2.59	-3.11	-1.08	-2.67
SCDA	10088M002	E	1.98	-1.75	0.04	1.37	3.55	-1.91	-1.46	0.36
SCDA	10088M002	U	5.30	3.10	0.01	3.10	9.99	-6.49	-2.68	0.66
SOPU	19386M001	N	0.83	-0.16	0.01	-0.73	1.51	0.70	-0.10	-0.88
SOPU	19386M001	E	1.56	1.34	1.44	-2.38	-1.65	-1.23	0.72	0.55
SOPU	19386M001	U	4.70	2.30	-6.36	0.84	-5.77	-5.63	4.37	1.32
TERU	13487M001	N	0.49	-0.08	0.06	-0.38	-0.32	0.96	-0.05	0.53
TERU	13487M001	E	0.73	-0.47	-0.19	-0.08	-1.05	1.18	0.55	0.40
TERU	13487M001	U	4.63	3.04	-0.54	-9.45	4.16	0.24	2.93	1.95
VITD	19385M001	N	0.99	-0.63	0.76					
VITD	19385M001	E	0.99	-0.61	0.78					
VITD	19385M001	U	2.74	-2.12	1.75					
YEBE	13420M001	N	0.80	0.58	1.03	-0.54	0.69	-1.23	-0.43	-0.09
YEBE	13420M001	E	0.48	0.43	-0.22	0.50	0.02	-0.28	-0.26	-0.86
YEBE	13420M001	U	2.82	-2.29	3.10	-0.19	-3.49	1.35	-4.26	0.73
ZARA	13462M001	N	0.27	-0.57	0.06	-0.23	0.22	-0.09	0.02	-0.09
ZARA	13462M001	E	0.61	-0.26	-0.12	-1.07	0.74	-0.57	-0.37	0.08
ZARA	13462M001	U	1.82	0.58	-1.59	1.16	1.40	1.59	-2.10	-2.62

6.2 Datum verification

In this section, the datum verification is shown. A 3 parameter Helmert 3D (3 translations) is computed to the minimally constrained sites.

LOCAL GEODETIC DATUM: Igb14
RESIDUALS IN LOCAL SYSTEM (NORTH, EAST, UP)

NUM	NAME	FLG	RESIDUALS IN MILLIMETERS		
4	ACOR 13434M001	I W	-2.19	1.27	-0.83
12	ALAC 13433M001	I W	-0.08	0.07	0.70
15	ALBA 13452M001	I W	0.12	-0.49	1.96
21	ALME 13437M001	I W	-1.59	-0.22	2.19
47	BCLN 13412M001	I W	0.51	-1.45	1.10
52	BELL 13431M001	I W	0.78	-1.59	3.70
71	BORR 13480M001	I W	-1.11	-0.07	-2.46
76	BRST 10004M004	I W	-1.98	1.37	0.82
104	CACE 13447M001	I W	0.92	0.89	1.18
116	CANT 13438M001	I W	-1.66	1.04	-1.84
117	CARG 19412M001	I W	1.21	-1.11	0.19
122	CASE 13494M001	I W	-1.26	1.47	0.13
128	CEU1 13449M002	I W	0.42	-0.95	-4.03
143	COBA 13453M001	I W	0.37	0.29	-2.65
162	CREU 13432M001	I W	-0.48	0.66	1.11
204	EBRE 13410M001	I W	1.08	0.69	0.33
222	ESCO 13435M001	I W	-1.66	1.21	-1.74
299	HUEL 13451M001	I W	2.14	-4.62	-3.73
316	IZAN 31309M002	I W	0.26	0.29	1.31
385	LLIV 13436M001	I W	0.73	1.03	1.43
390	LPAL 81701M001	I W	5.24	-1.30	4.32
392	LROC 10023M001	I W	-0.43	1.26	-0.69
421	MAS1 31303M002	I W	1.03	0.66	0.95
432	MELI 19379M001	I W	2.07	-0.48	-0.01
493	PASA 19351S001	I W	-0.11	0.79	-2.02
553	RID1 13448M002	I W	-1.64	0.48	-4.37
558	SALA 13469M001	I W	0.39	1.26	-7.01
566	SCOA 10088M002	I W	-3.68	-0.08	-6.21
574	SFER 13402M004	I W	2.56	-1.18	-0.31
599	SONS 13446M001	I W	-0.36	2.17	5.12
700	VALA 13463M002	I W	0.72	0.63	1.16
704	VALE 13439M001	I W	0.43	-0.46	-1.36
715	VIGO 13450M001	I W	0.40	-2.62	4.50
752	YEBE 13420M001	I W	-1.94	-1.49	7.34
755	ZARA 13462M001	I W	-0.42	0.77	-0.45
764	ZIMM 14001M004	I W	-0.80	-0.20	0.17
	RMS / COMPONENT		1.61	1.34	3.01
	MEAN		-0.00	-0.00	0.00
	MIN		-3.68	-4.62	-7.01
	MAX		5.24	2.17	7.34

NUMBER OF PARAMETERS : 3
NUMBER OF COORDINATES : 108
RMS OF TRANSFORMATION : 2.12 MM

BARYCENTER COORDINATES:

LATITUDE : 40 0 32.53
LONGITUDE : - 3 31 28.72
HEIGHT : -36.203 KM

PARAMETERS:

TRANSLATION IN N : 0.00 +- 0.35 MM
TRANSLATION IN E : 0.00 +- 0.35 MM
TRANSLATION IN U : -0.00 +- 0.35 MM

6.3 Adjustment Statistics

In this section, the summary of the global adjustment and not subnetworks are shown. Also, the Helmert parameters of the combined solution with respect to the daily solutions are shown.

```
* STATISTICAL PARAMETER-----VALUE(S)-----
NUMBER OF OBSERVATIONS          18599954
NUMBER OF UNKNOWN(S)           217949
NUMBER OF DEGREES OF FREEDOM    18382005
PHASE MEASUREMENTS SIGMA       0.00100
SAMPLING INTERVAL (SECONDS)     180
VARIANCE FACTOR                 1.867913253680028

Helmert Transformation Parameters With Respect to Combined Solution:
-----
Sol  Rms (m)      Translation (m)      Rotation (")      Scale (ppm)
      X          Y          Z          X          Y          Z
-----
  1  0.00198      0.0072 -0.0027 -0.0035  0.0001  0.0002 -0.0000  -0.00060
  2  0.00201      0.0039  0.0059 -0.0037 -0.0000  0.0002  0.0002  -0.00008
  3  0.00205      0.0105 -0.0037 -0.0207  0.0002  0.0007 -0.0000  0.00073
  4  0.00255     -0.0103 -0.0467  0.0160  0.0009 -0.0006 -0.0013  -0.00068
  5  0.00179     -0.0054 -0.0098  0.0078  0.0001 -0.0003 -0.0003  -0.00023
  6  0.00194     -0.0281 -0.0311  0.0326  0.0005 -0.0014 -0.0009  -0.00012
  7  0.00141     -0.0117  0.0055  0.0195  -0.0002 -0.0007  0.0001  -0.00043
```

```
Statistics of individual solutions:
-----
File  RMS (m)      DOF  Chi**2/DOF  #Observations authentic / pseudo  #Parameters explicit / implicit / singular
-----
  1  0.00136      2705119      1.85          2738350      3          984      32250      0
  2  0.00137      2672168      1.87          2706390      3          975      33250      0
  3  0.00135      2651538      1.83          2684018      3          969      31514      0
  4  0.00150      2478253      2.26          2509199      3          900      30049      0
  5  0.00138      2490363      1.89          2520401      3          903      29138      0
  6  0.00134      2659876      1.80          2691595      3          966      30756      0
  7  0.00125      2719048      1.57          2750001      3          969      29987      0
```

7 Equipment

7.1 Receiver List

Serial numbers not shown.

```
*SITE PT SOLN T DATA_START__ DATA_END____ DESCRIPTION_____ S/N__ FIRMWARE____
ACOR  A  1 P 21:290:00000 21:296:86370 LEICA GR50      -----
ALDA  A  1 P 21:290:00000 21:291:86370 LEICA GR10      -----
ALSA  A  1 P 21:290:00000 21:296:86370 LEICA GR50      -----
AMUR  A  1 P 21:290:00000 21:291:86370 LEICA GR10      -----
BIAZ  A  1 P 21:290:00000 21:296:86370 SPECTRA SP90M   -----
BIDA  A  1 P 21:290:00000 21:296:86370 LEICA GR10      -----
BRZR  A  1 P 21:290:00000 21:296:86370 LEICA GR30      -----
CACE  A  1 P 21:290:00000 21:296:86370 TRIMBLE NETR9   -----
CANT  A  1 P 21:290:00000 21:296:86370 LEICA GR10      -----
CHER  A  1 P 21:290:00000 21:296:86370 LEICA GR30      -----
CREU  A  1 P 21:290:00000 21:296:86370 LEICA GR50      -----
EBRE  A  1 P 21:290:00000 21:296:86370 LEICA GR50      -----
ELGE  A  1 P 21:290:00000 21:296:86370 LEICA GR30      -----
EMAZ  A  1 P 21:290:00000 21:291:86370 LEICA GR30      -----
GERN  A  1 P 21:290:00000 21:296:86370 LEICA GR30      -----
HOND  A  1 P 21:290:00000 21:296:86370 LEICA GR50      -----
IGEL  A  1 P 21:290:00000 21:296:86370 LEICA GR30      -----
ISPS  A  1 P 21:290:00000 21:296:86370 TRIMBLE NETR9   -----
KAST  A  1 P 21:290:00000 21:291:86370 LEICA GR30      -----
LARE  A  1 P 21:290:00000 21:296:86370 LEICA GR50      -----
LAZK  A  1 P 21:290:00000 21:296:86370 LEICA GR30      -----
LEIT  A  1 P 21:290:00000 21:296:86370 LEICA GR50      -----
ORON  A  1 P 21:290:00000 21:296:86370 LEICA GR50      -----
PAS2  A  1 P 21:290:03600 21:296:86370 STONEX SC2200   -----
PASA  A  1 P 21:290:00000 21:296:86370 LEICA GR30      -----
RIO1  A  1 P 21:290:00000 21:296:86370 LEICA GR25      -----
SALA  A  1 P 21:290:00000 21:296:86370 TRIMBLE NETR9   -----
SCOA  A  1 P 21:290:00000 21:296:86370 LEICA GR25      -----
SOPU  A  1 P 21:290:00000 21:296:86370 LEICA GR30      -----
TERU  A  1 P 21:290:00000 21:296:86370 LEICA GR50      -----
VITO  A  1 P 21:290:00000 21:291:86370 LEICA GR10      -----
YEBE  A  1 P 21:290:00000 21:296:86370 LEICA GR50      -----
ZARA  A  1 P 21:290:00000 21:296:86370 TRIMBLE NETR9   -----
```

7.2 Antennas

Serial number ONLY provided in case individual calibrations are available.

```
*SITE PT SOLN T DATA_START__ DATA_END____ DESCRIPTION_____ S/N__
ACOR  A  1 P 21:290:00000 21:296:86370 LEIAT504      LEIS -----
ALDA  A  1 P 21:290:00000 21:291:86370 LEIAS10      NONE -----
ALSA  A  1 P 21:290:00000 21:296:86370 LEIAR10      NONE -----
```

AMUR	A	1	P	21:290.00000	21:291:86370	LEIAS10	NONE	----
BIAZ	A	1	P	21:290.00000	21:296:86370	LEIAR25	LEIT	----
BIDA	A	1	P	21:290.00000	21:296:86370	LEIAS10	NONE	----
BRZR	A	1	P	21:290.00000	21:296:86370	LEIAS10	NONE	----
CACE	A	1	P	21:290.00000	21:296:86370	TRM29659.00	NONE	----
CANT	A	1	P	21:290.00000	21:296:86370	LEIAR25.R4	LEIT	25066
CHER	A	1	P	21:290.00000	21:296:86370	LEIAR10	NONE	----
CREU	A	1	P	21:290.00000	21:296:86370	LEIAR25.R4	NONE	26357
EBRE	A	1	P	21:290.00000	21:296:86370	LEIAR25.R4	NONE	26359
ELGE	A	1	P	21:290.00000	21:296:86370	LEIAR25.R4	LEIT	----
EMAZ	A	1	P	21:290.00000	21:291:86370	LEIAS10	NONE	----
GERN	A	1	P	21:290.00000	21:296:86370	LEIAS10	NONE	----
HOND	A	1	P	21:290.00000	21:296:86370	LEIAR20	LEIM	41012
IGEL	A	1	P	21:290.00000	21:296:86370	LEIAS10	NONE	----
ISPS	A	1	P	21:290.00000	21:296:86370	TRM59900.00	SCIS	----
KAST	A	1	P	21:290.00000	21:291:86370	LEIAS10	NONE	----
LARE	A	1	P	21:290.00000	21:296:86370	LEIAR20	LEIM	----
LAZK	A	1	P	21:290.00000	21:296:86370	LEIAR25.R4	LEIT	----
LEIT	A	1	P	21:290.00000	21:296:86370	LEIAR10	NONE	----
ORDN	A	1	P	21:290.00000	21:296:86370	LEIAR10	NONE	----
PAS2	A	1	P	21:290.03600	21:296:86370	LEIAR20	LEIM	73034
PASA	A	1	P	21:290.00000	21:296:86370	LEIAR20	LEIM	73034
RIO1	A	1	P	21:290.00000	21:296:86370	LEIAR25.R4	LEIT	25138
SALA	A	1	P	21:290.00000	21:296:86370	LEIAR25	NONE	----
SCDA	A	1	P	21:290.00000	21:296:86370	TRM55971.00	NONE	----
SOPU	A	1	P	21:290.00000	21:296:86370	LEIAS10	NONE	----
TERU	A	1	P	21:290.00000	21:296:86370	LEIAR20	LEIM	49044
VITO	A	1	P	21:290.00000	21:291:86370	LEIAS10	NONE	----
YEBE	A	1	P	21:290.00000	21:296:86370	LEIAR20	LEIM	49016
ZARA	A	1	P	21:290.00000	21:296:86370	TRM29659.00	NONE	----

7.3 Eccentricities

*SITE	PT	SOLN	T	DATA_START_	DATA_END_	AXE	ARP->BENCHMARK(M)	UP_	NORTH_	EAST_
ACOR	A	1	P	21:290.00000	21:296:86370	UNE	3.0460	0.0000	0.0000	0.0000
ALDA	A	1	P	21:290.00000	21:291:86370	UNE	0.0000	0.0000	0.0000	0.0000
ALSA	A	1	P	21:290.00000	21:296:86370	UNE	0.0000	0.0000	0.0000	0.0000
AMUR	A	1	P	21:290.00000	21:291:86370	UNE	0.0000	0.0000	0.0000	0.0000
BIAZ	A	1	P	21:290.00000	21:296:86370	UNE	0.0000	0.0000	0.0000	0.0000
BIDA	A	1	P	21:290.00000	21:296:86370	UNE	0.0000	0.0000	0.0000	0.0000
BRZR	A	1	P	21:290.00000	21:296:86370	UNE	0.0771	0.0000	0.0000	0.0000
CACE	A	1	P	21:290.00000	21:296:86370	UNE	0.0600	0.0000	0.0000	0.0000
CANT	A	1	P	21:290.00000	21:296:86370	UNE	3.0490	0.0000	0.0000	0.0000
CHER	A	1	P	21:290.00000	21:296:86370	UNE	0.0000	0.0000	0.0000	0.0000
CREU	A	1	P	21:290.00000	21:296:86370	UNE	0.0770	0.0000	0.0000	0.0000
EBRE	A	1	P	21:290.00000	21:296:86370	UNE	0.0770	0.0000	0.0000	0.0000
ELGE	A	1	P	21:290.00000	21:296:86370	UNE	0.0000	0.0000	0.0000	0.0000
EMAZ	A	1	P	21:290.00000	21:291:86370	UNE	0.0350	0.0000	0.0000	0.0000
GERN	A	1	P	21:290.00000	21:296:86370	UNE	0.0771	0.0000	0.0000	0.0000
HOND	A	1	P	21:290.00000	21:296:86370	UNE	0.0771	0.0000	0.0000	0.0000
IGEL	A	1	P	21:290.00000	21:296:86370	UNE	0.0000	0.0000	0.0000	0.0000
ISPS	A	1	P	21:290.00000	21:296:86370	UNE	0.0350	0.0000	0.0000	0.0000
KAST	A	1	P	21:290.00000	21:291:86370	UNE	0.0350	0.0000	0.0000	0.0000
LARE	A	1	P	21:290.00000	21:296:86370	UNE	0.0000	0.0000	0.0000	0.0000
LAZK	A	1	P	21:290.00000	21:296:86370	UNE	0.0000	0.0000	0.0000	0.0000
LEIT	A	1	P	21:290.00000	21:296:86370	UNE	0.0000	0.0000	0.0000	0.0000
ORDN	A	1	P	21:290.00000	21:296:86370	UNE	0.0000	0.0000	0.0000	0.0000
PAS2	A	1	P	21:290.03600	21:296:86370	UNE	0.0000	0.0000	0.0000	0.0000
PASA	A	1	P	21:290.00000	21:296:86370	UNE	0.0000	0.0000	0.0000	0.0000
RIO1	A	1	P	21:290.00000	21:296:86370	UNE	0.0606	0.0000	0.0000	0.0000
SALA	A	1	P	21:290.00000	21:296:86370	UNE	0.0600	0.0000	0.0000	0.0000
SCDA	A	1	P	21:290.00000	21:296:86370	UNE	0.0000	0.0000	0.0000	0.0000
SOPU	A	1	P	21:290.00000	21:296:86370	UNE	0.0771	0.0000	0.0000	0.0000
TERU	A	1	P	21:290.00000	21:296:86370	UNE	0.0600	0.0000	0.0000	0.0000
VITO	A	1	P	21:290.00000	21:291:86370	UNE	0.0000	0.0000	0.0000	0.0000
YEBE	A	1	P	21:290.00000	21:296:86370	UNE	0.0000	0.0000	0.0000	0.0000
ZARA	A	1	P	21:290.00000	21:296:86370	UNE	3.2590	0.0000	0.0000	0.0000

8 Inconsistencies (logsheet-RINEX metadata)

The following inconsistencies were found comparing the data available in the logsheets and the RINEX headers:

2021-11-06 23:28 UTC | MUL12960.210 | ANTENNA TYPE | LEIAT504GG | LEIS -> LEIAR25 | LEIT

9 References

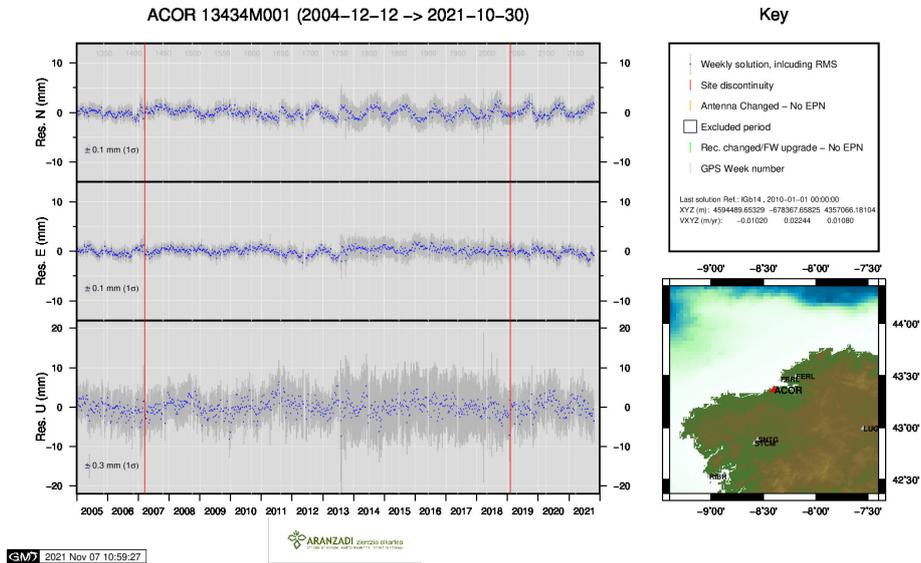
C. Boucher and Z. Altamimi (2011): *Specifications for reference frame fixing in the analysis of a EUREF GPS campaign*. etrs89.ensg.ign.fr/memo-V8.pdf

EPN Coordination Group and the EPN Central Bureau (2018): *Guidelines for the EPN Analysis Centres*. epncb.oma.be/documentation/guidelines/guidelines_analysis_centres.pdf

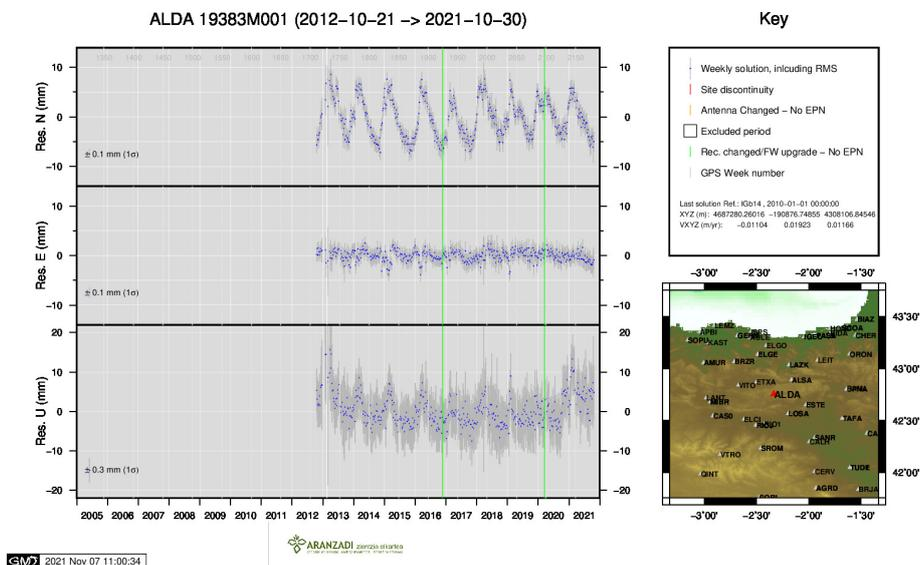
Z. Altamimi (2018): *EUREF Technical Note 1: Relationship and Transformation between the International and the European Terrestrial Reference Systems*. etrs89.ensg.ign.fr/pub/EUREF-TN-1.pdf

10 Cumulative Time Series

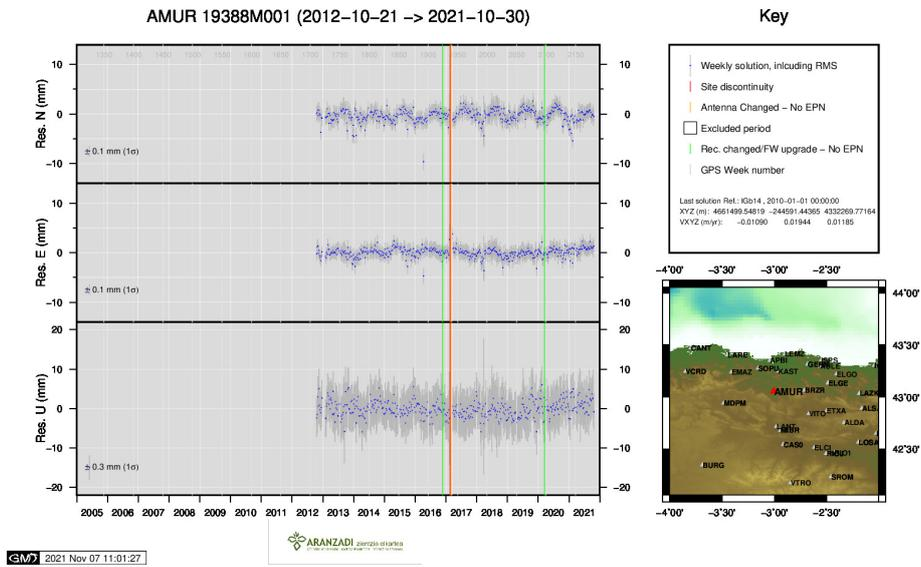
Time series of stations. Latest plots at: <http://geolabpasaia.org/gnss/ARA-net/TSeries/>, or click on the caption of each image.



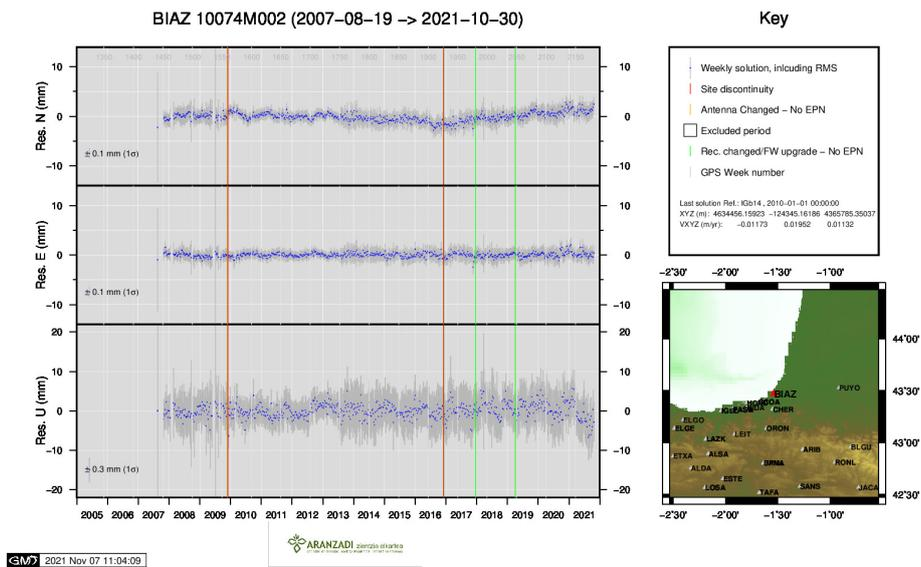
1) ACOR



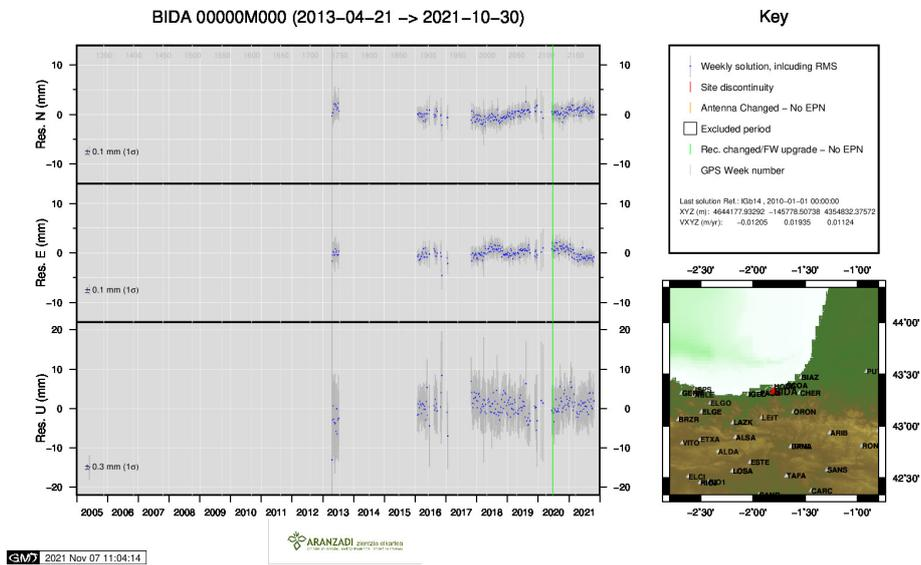
2) ALDA



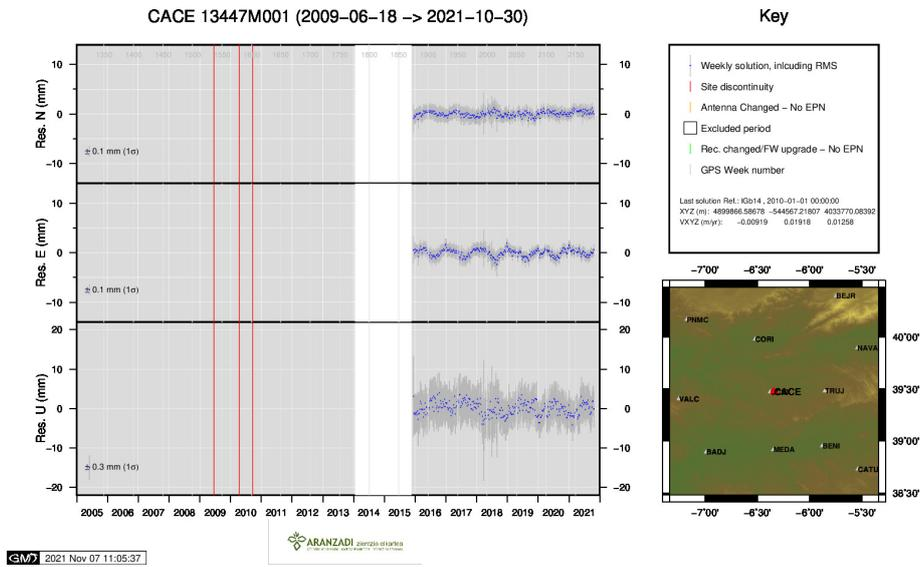
3) AMUR



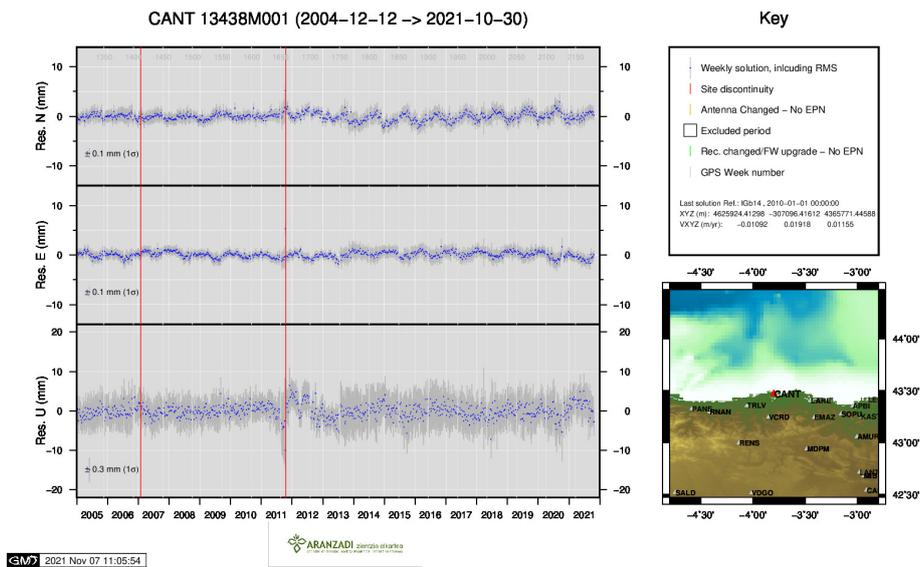
4) BIAZ



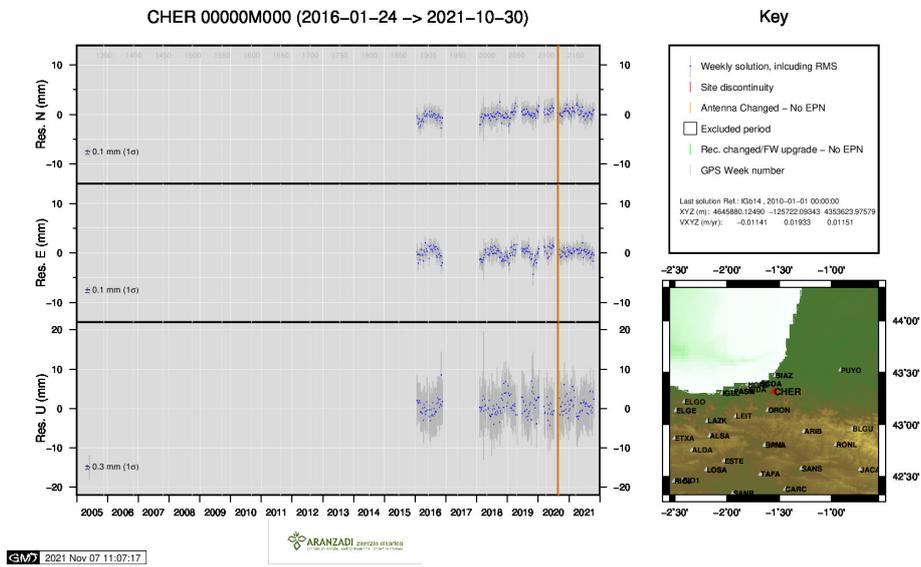
5) BIDA



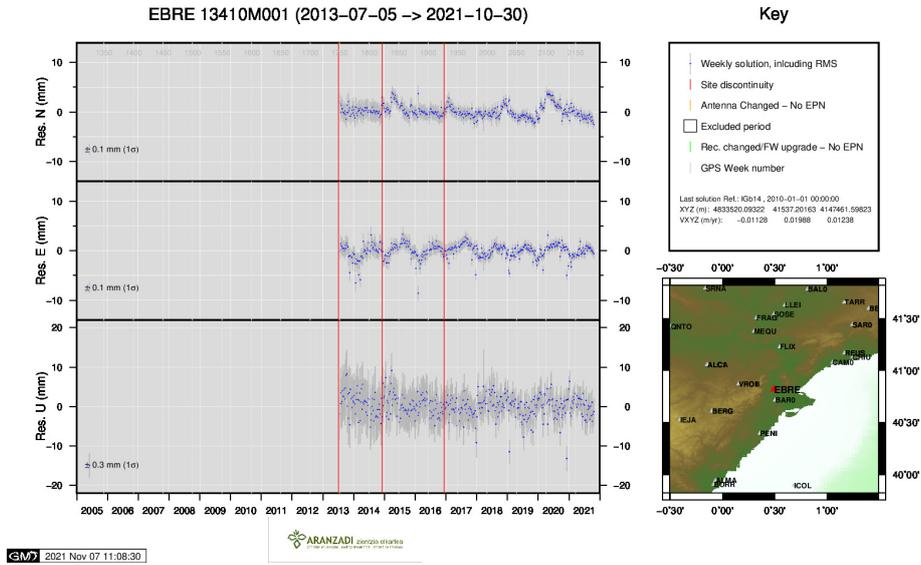
6) CACE



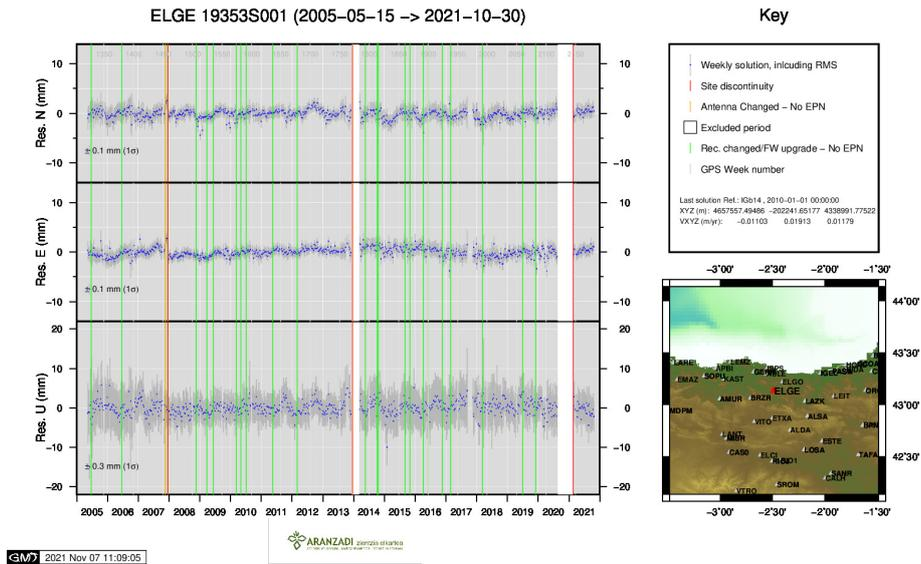
7) CANT



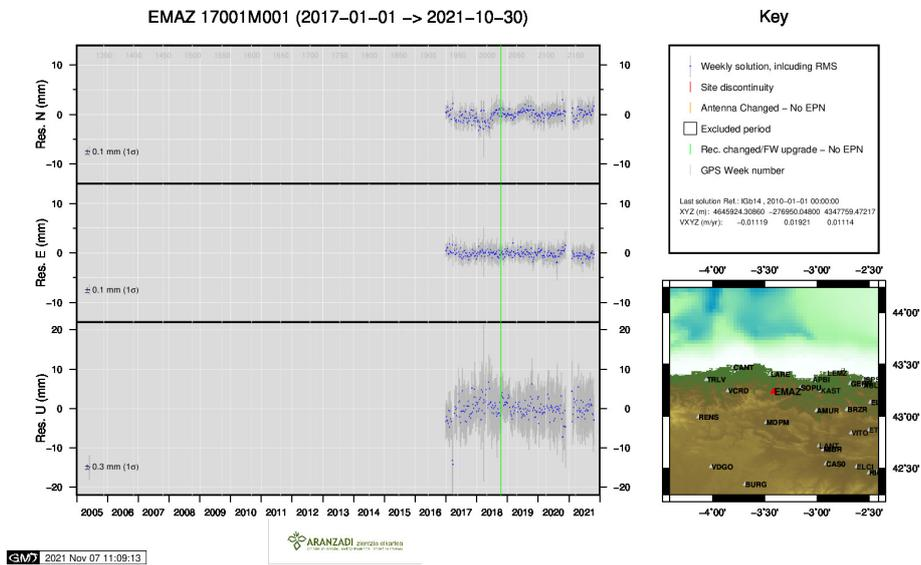
8) CHER



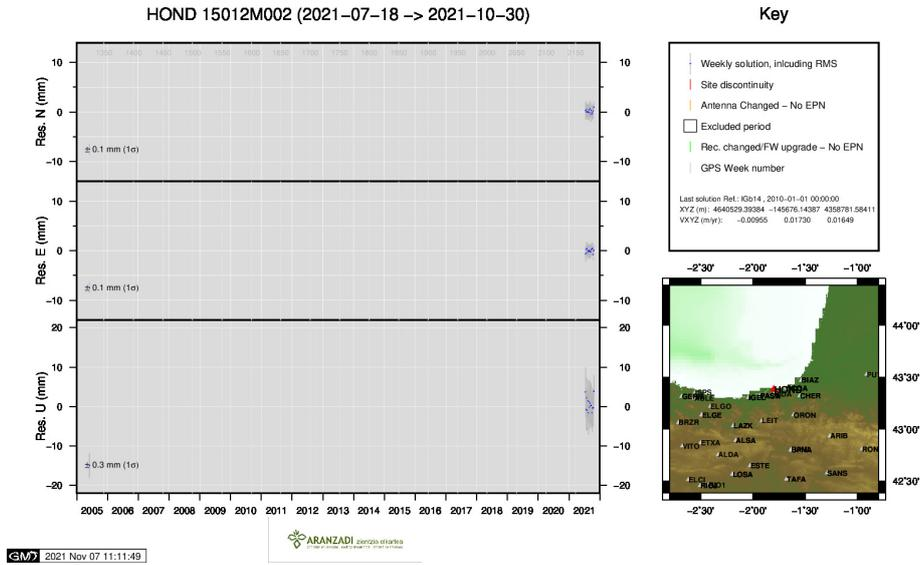
9) EBRE



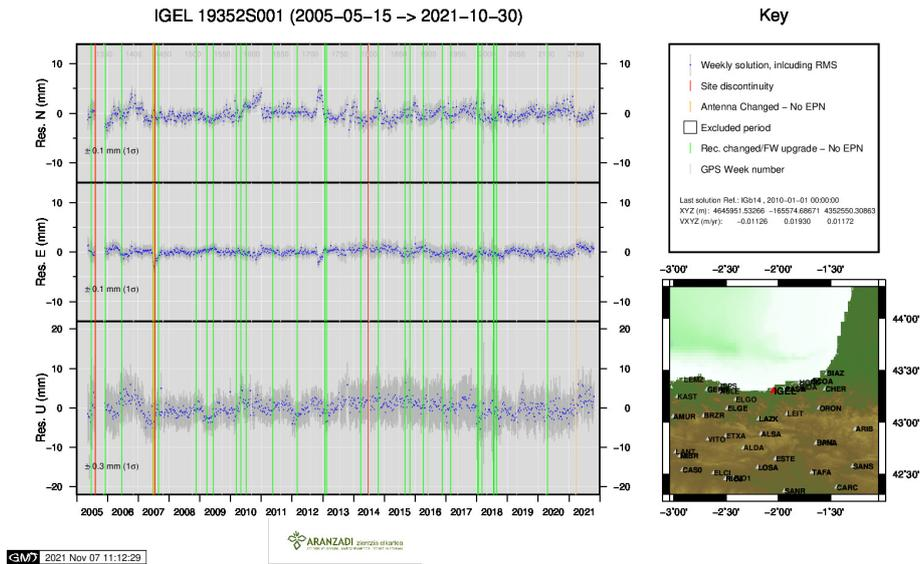
10) ELGE



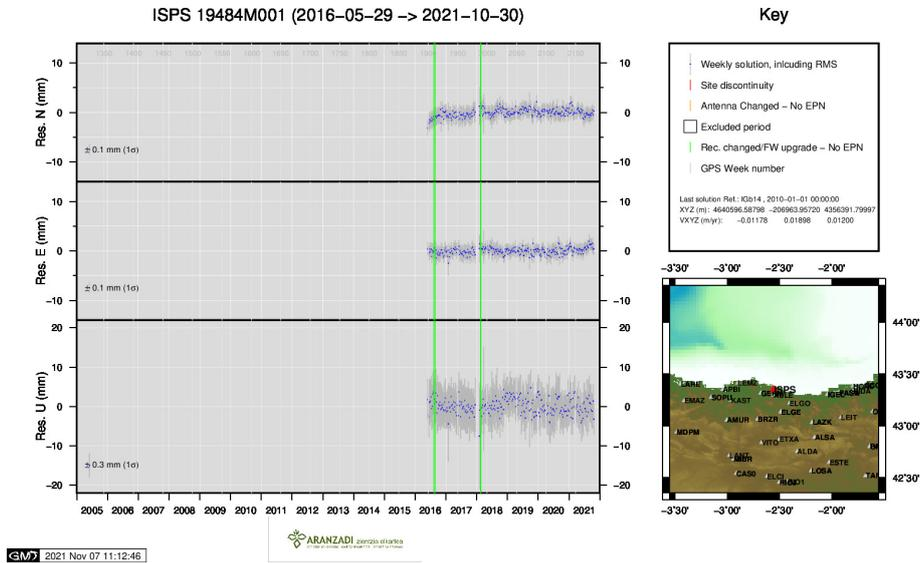
11) EMAZ



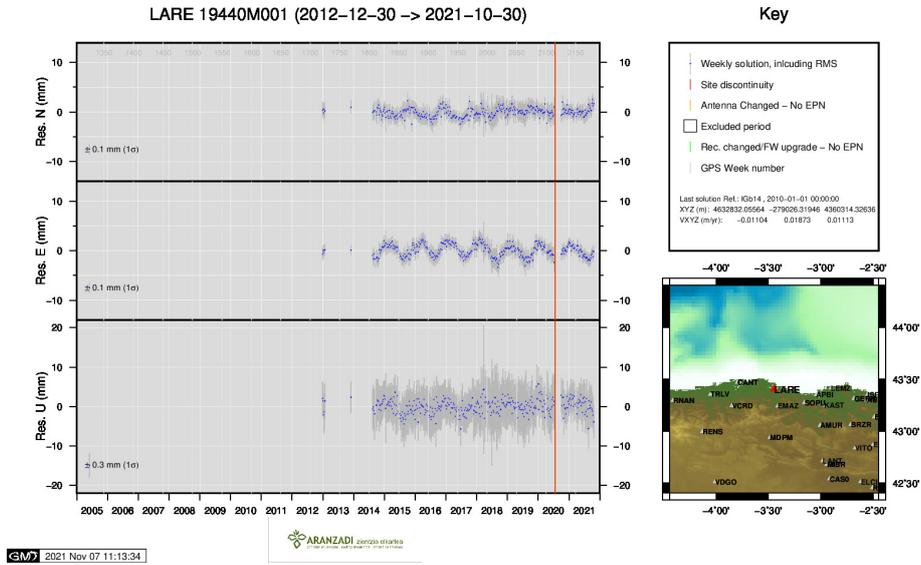
12) HOND



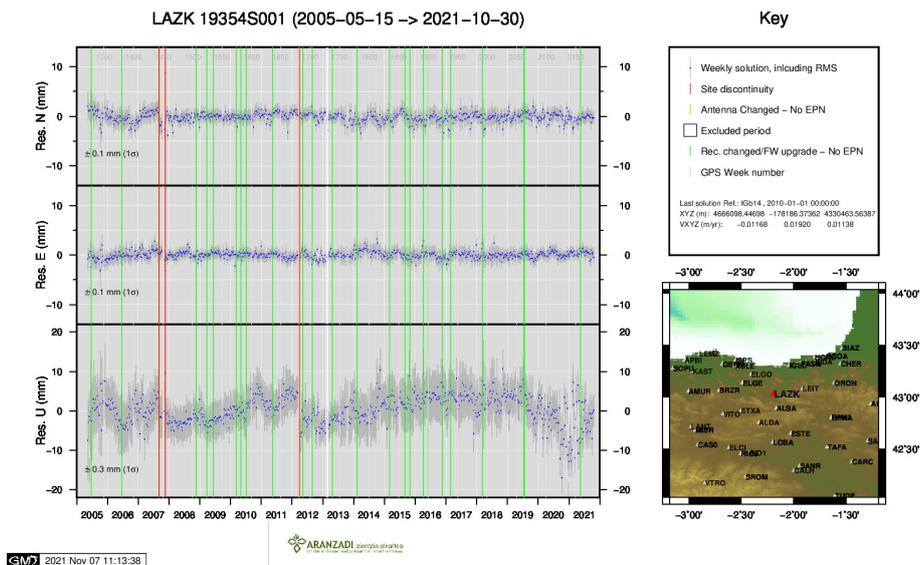
13) IGEL



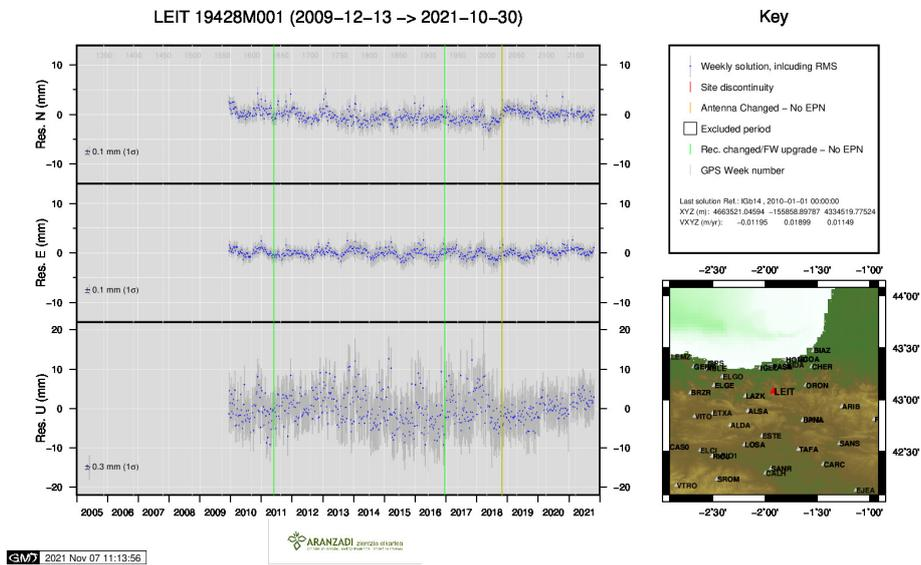
14) ISPS



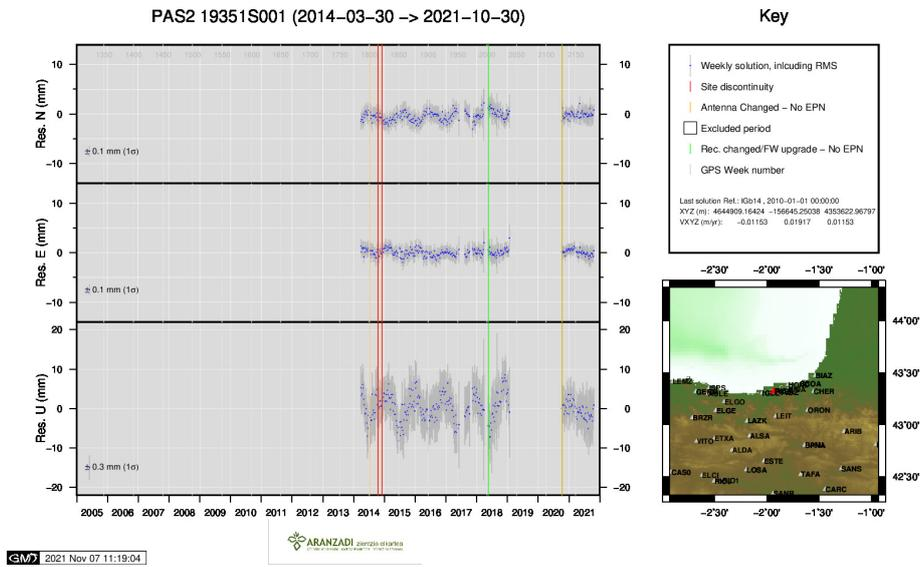
15) LARE



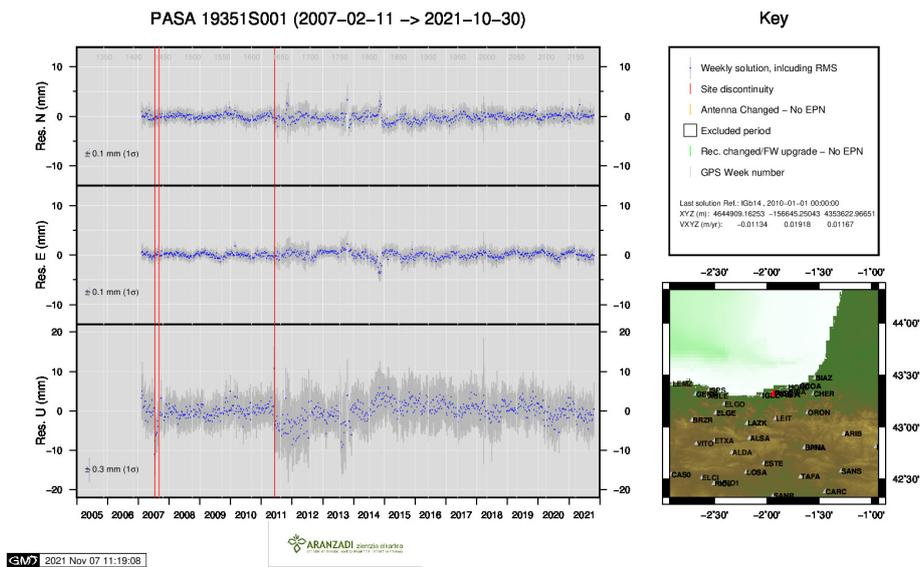
16) LAZK



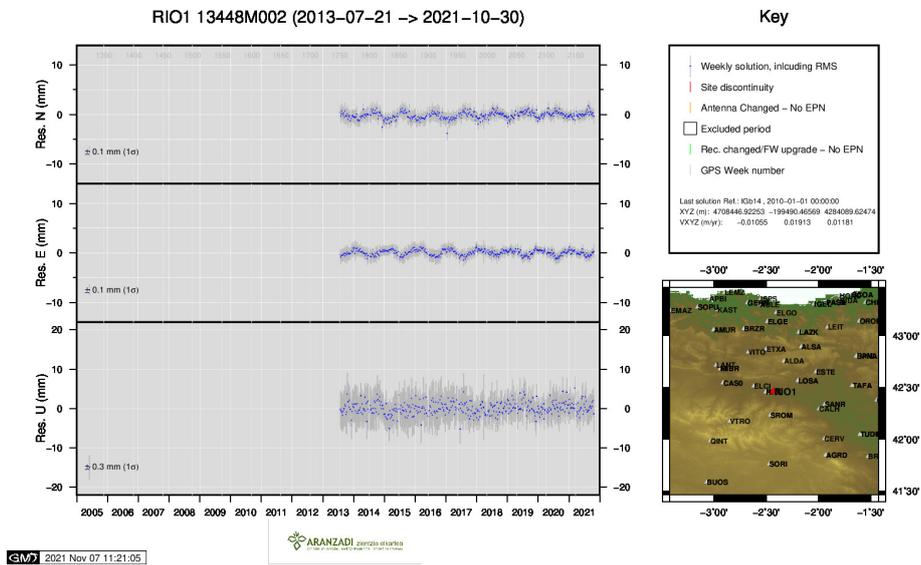
17) LEIT



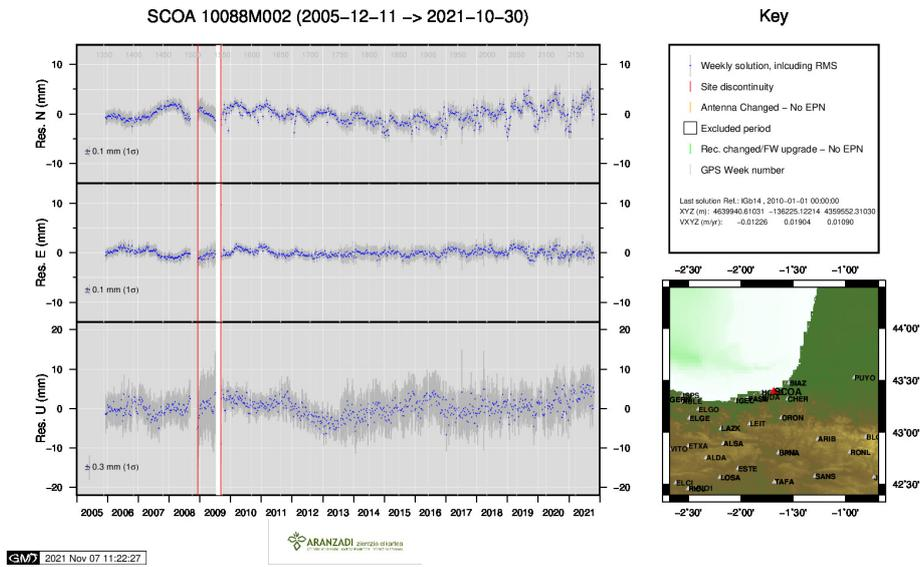
18) PAS2



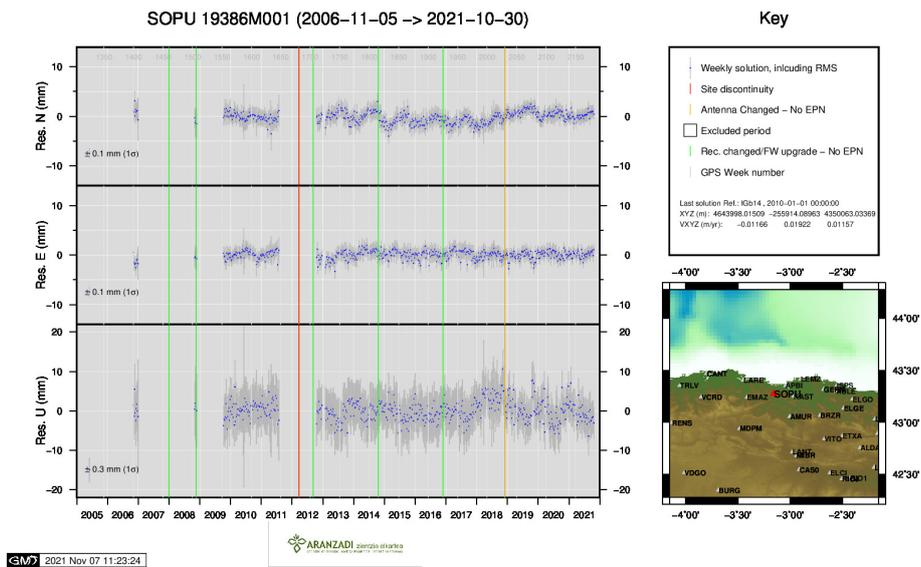
19) PASA



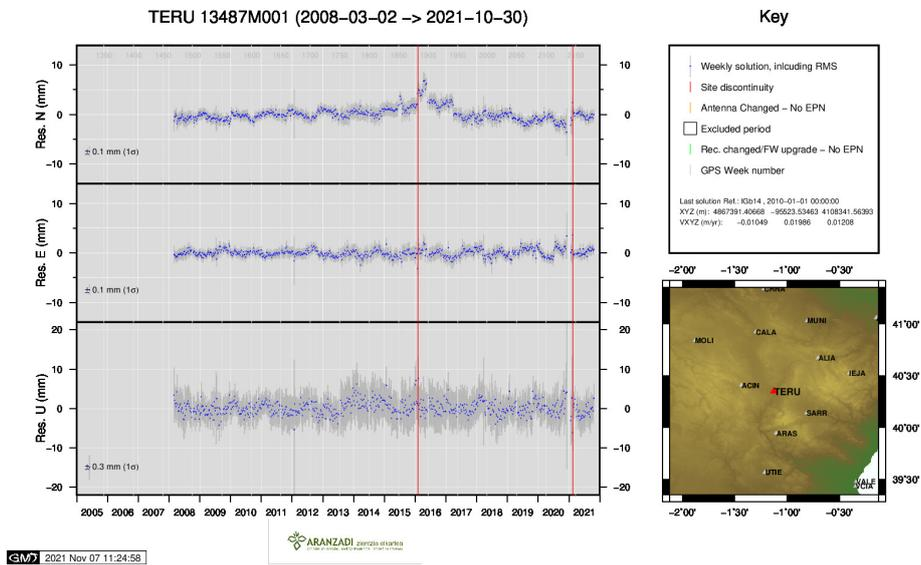
20) RIO1



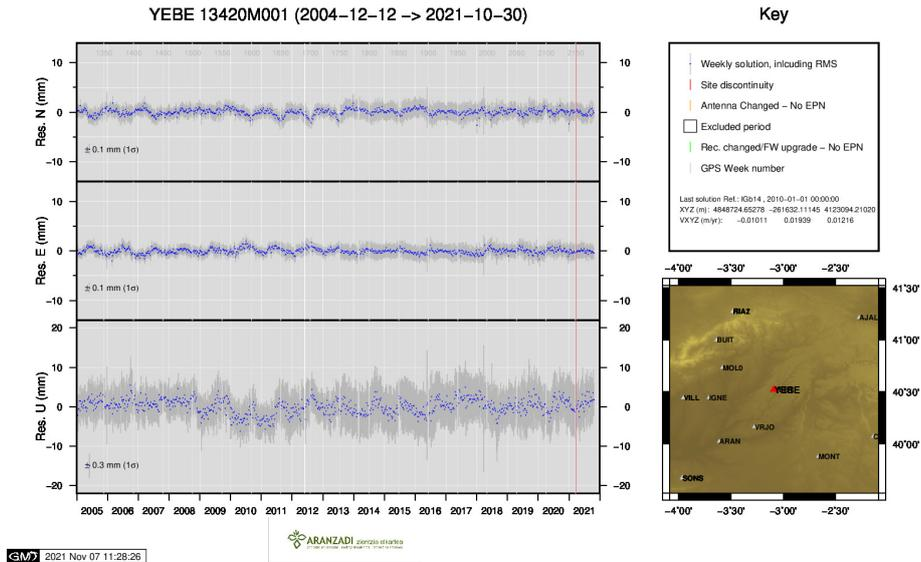
21) SCOA



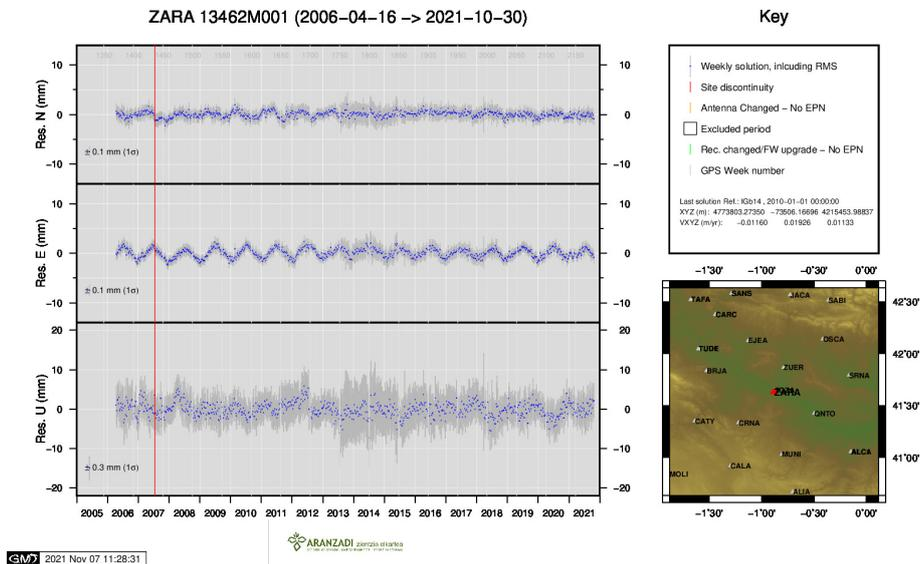
22) SOPU



23) TERU



24) YEBE



25) ZARA